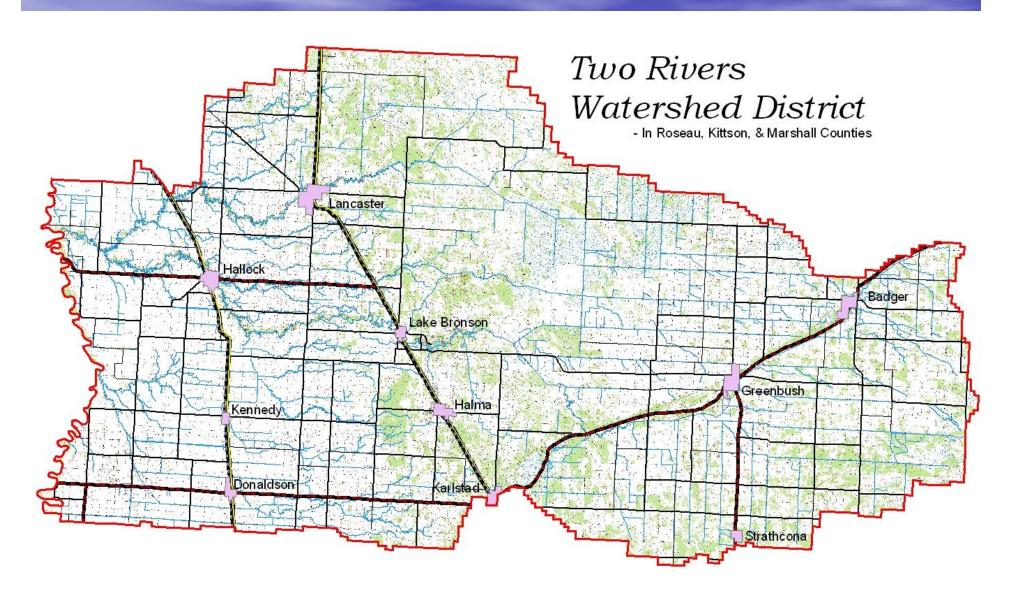
Two Rivers Watershed District

56 + Years of Water Management

Association of Townships March 9, 2015





Two Rivers Watershed District Quick Facts

- Established October 1957, the 2nd WD in the State of MN – purpose drainage / flood control
- 7 Member Board of Managers; Employs 2 staff people
 - Comprises 1,462 square miles in parts of Roseau, Kittson, & Marshall Counties
- Borders ND, Canada, & 3 other Watershed Districts
- Approximately 500 feet of fall from east to west

50 Year Timeline

1950's – District Organized - Overall Plan, By-Laws

- 1960's Middle Branch & North Branch Projects
- 1970's Soler #4, Dewey #5 Ditches
- 1980's Nereson Impoundment, Developed Rules
 - 1990's Hired 1st employee, Monitoring Initiatives

Water Quality, Culvert Inventory, Streamflow, Snow Survey
 Information & Education

2000's – Ross Impoundment, Kennedy #6, Springbrook projects; Expanded Staff to 2 people

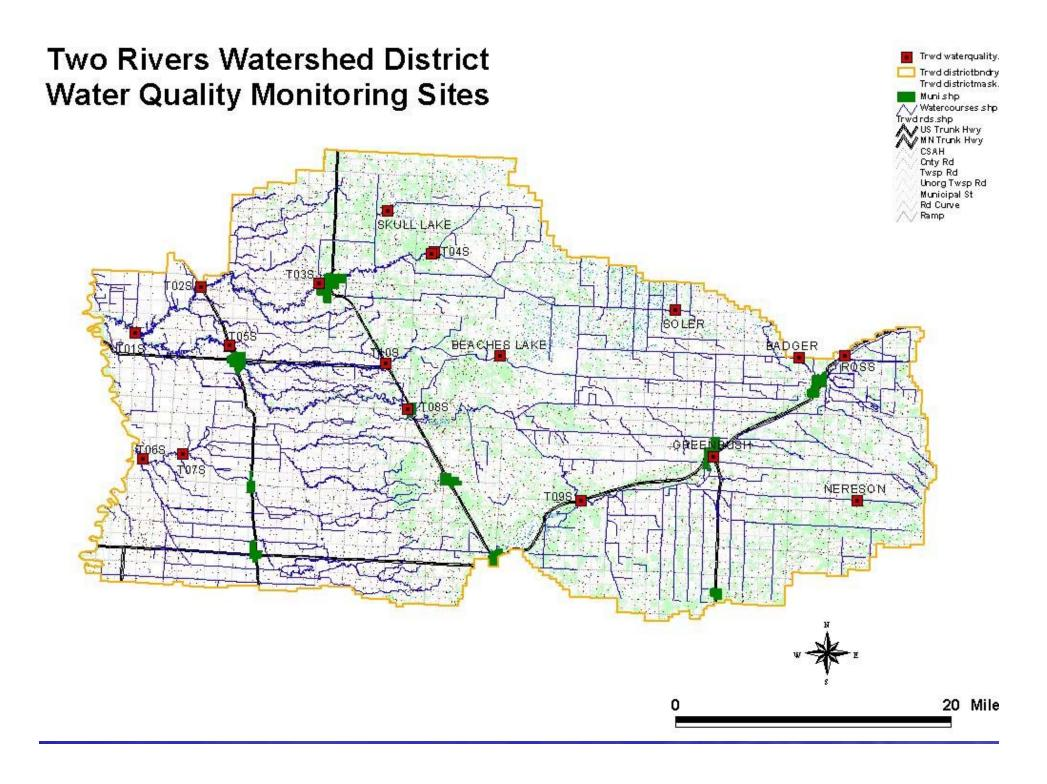
 The Future – Quick Impoundment, Klondike Clean Water Retention Project #11, other projects

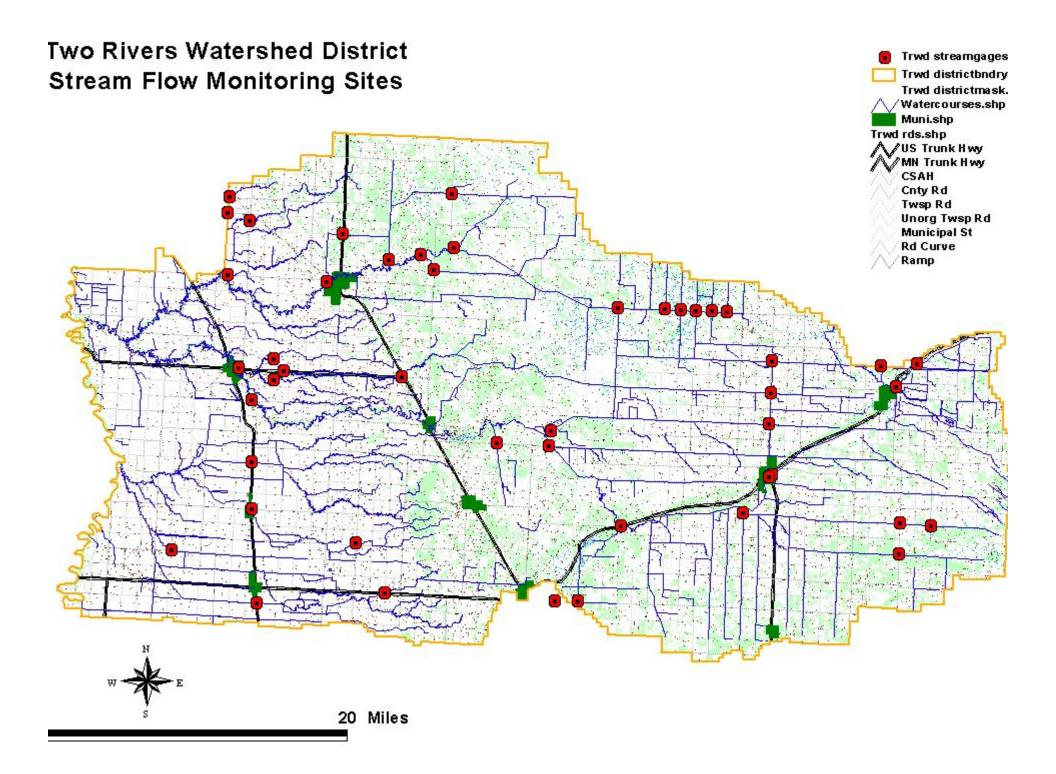
Monitoring & Data Collection Activities

Water Quality
Stream Flow
Snow Survey
Culvert Inventory
Permitting
Education Programs
Other











Information & Education Activities

- Envirothon
- River Watch
 - **Quarterly Newsletters**
 - Flood Reporting
 - News Releases





Two Rivers WD Projects

• Ring Dikes

Impoundments

Ditches



Impoundments



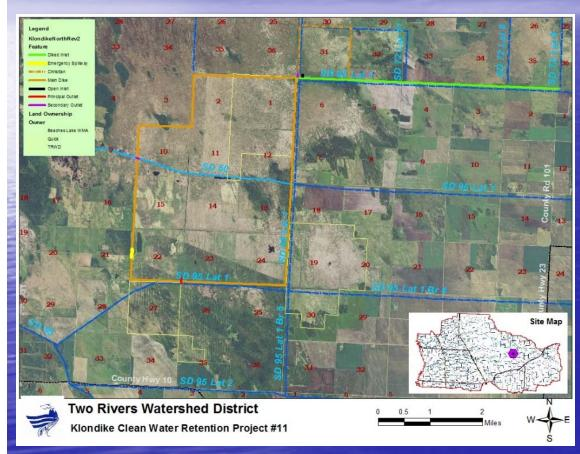


 Nereson, Ross #7, Skull Lake, Quick, KCWRP #11

 9,241 acre feet of storage existing

 35,500 acre feet proposed

Klondike Clean Water Retention Project #11



Footprint = 12 sq mi

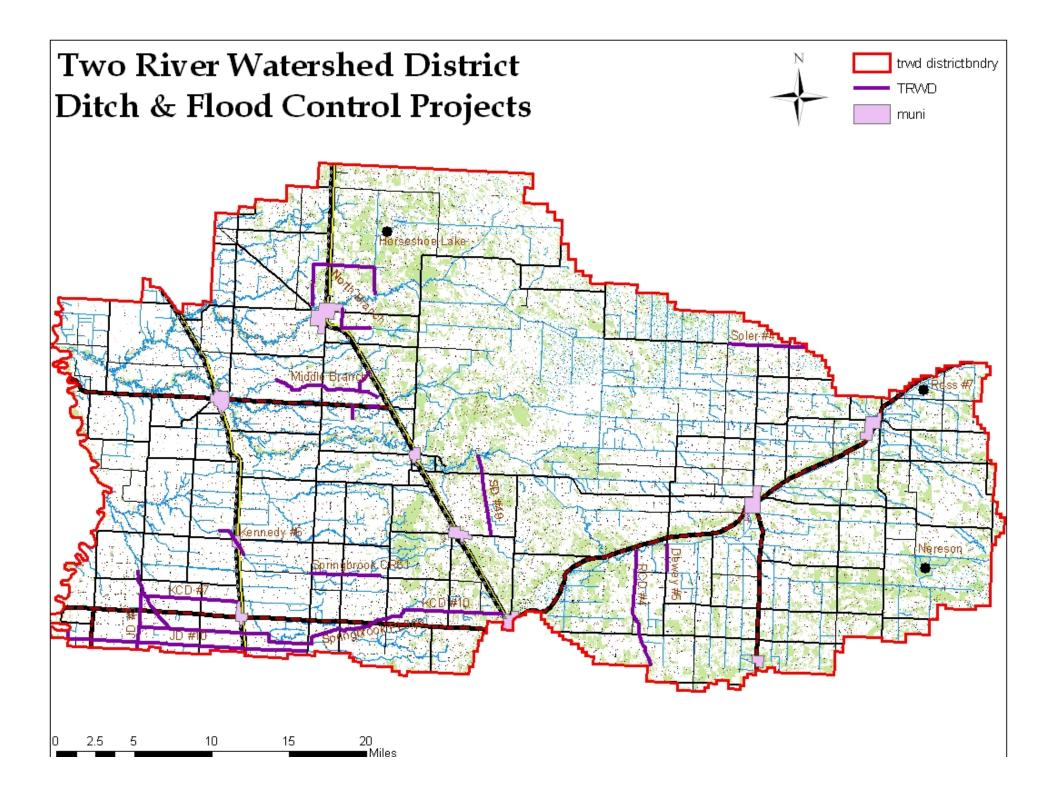
- = 30,500 ac ft storage
- 17 miles dike, 1 inlet & 3 outlets
- Will control 4" of runoff from 143 sq mi
- Provides adequate outlet for SD #95
- Provides flood storage for Red River
- Provides habitat and water quality benefits

Jurisdiction of Ditches Approximately 92 miles





- Middle Branch
- North Branch
- Soler #4
- Roseau CD #4
- Dewey #5 Improvement
- Kittson CD #7
- Kittson CD #10
- Judicial Ditch #3
- Judicial Ditch #10
- State Ditch #49
- SD #85 Improvement



Recent Construction Projects

Kennedy #6
Judicial Ditch #10 Repair
Ross #7
Springbrook – PL566

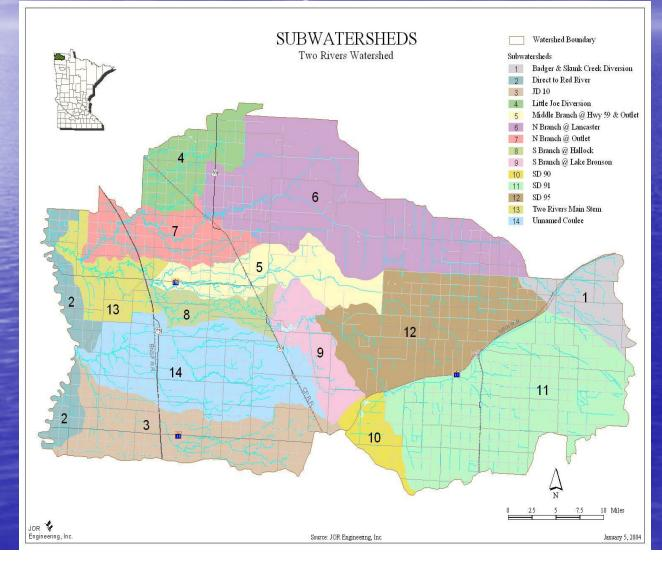




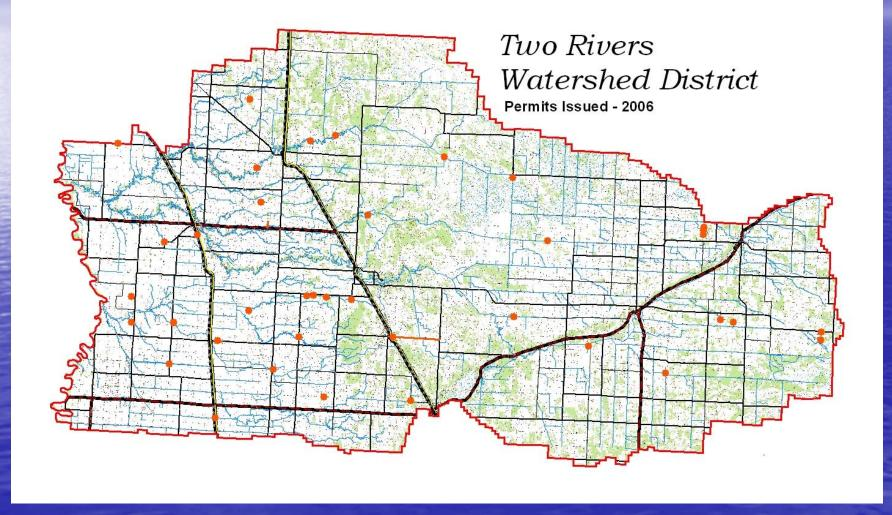


Short & Long Range Planning

• Overall Plan July 2004



Permitting



Priorities For 2015 & Beyond

Klondike Clean Water Retention Prj #11
Quick Impoundment
Water Quality – WRAPS
Drainage Ditch Maintenance
Continue Monitoring and Data Collection
Update Overall Plan

Questions – Comments?

Dan Money Two Rivers Watershed District 410 5th Street S., Suite 112 Hallock, MN 56728 218-843-3333 Daniel.money@mn.nacdnet.net